# Publicly Available Data On Crime and Justice in the District of Columbia

Presented

by

Sean J. Goliday, PhD

David Mazeika

Criminal Justice Coordinating Council

Statistical Analysis Center



# Overview

Today the goal is to highlight publicly available District of Columbia specific data resources that may accessed by potential applicants.

# Socio-Demographic & Economic Indicators

## 2010 US Decennial Census Data File

• 10 year survey that provides **population counts** on age, sex, race, family relationship, income and benefits, and education, etc.

# **American Community Survey**

• Annual survey that provides <u>estimated data</u> on age, sex, race, family relationship, income and benefits, and education, etc.

# Neighborhood Info DC

• Provides <u>Ward-level</u> information on range of social, economic, and crime information in the District of Columbia.



# Neighborhood In C

Home

About Us

Neighborhood Profiles

Foreclosure:

lane

lesources

Prince George's

Ask a Question

Neighborhood Info DC works to support community organizations, neighborhood leadership and residents and government as they work to improve the quality of life for people throughout the District of Columbia.

On this web site, you'll find data on D.C. neighborhoods — population, race, ethnicity, income, poverty, employment, education, public assistance, single-parent families, low weight and teen births, income, housing, crime and more.



### Latest Reports

### Washington, D.C. Metropolitan Area Foreclosure Monitor - Summer 2011

A report by NeighborhoodInfo DC presenting quarterly data on foreclosures, mortgage delinquency, real estate owned (REO) properties, and the sales market in the D.C. metropolitan region (08-26-2011)

### NeighborhoodInfo DC Foreclosure Page

Our foreclosure page is now updated with July foreclosure maps and charts and provides resources about the national foreclosure crisis and its impact on the District of Columbia and the Washington region.

(07-18-11)

### Testimony by Peter Tatian (PDF)

Testimony before the DC Council Public Oversight Roundtable on District Government Home Foreclosure Prevention Programs. (6-20-11)

Where Kids Go: The Foreclosure Crisis and Mobility In Washington, D.C. (PDF) In this brief we focus on two sources of instability in the lives of public school students in Washington, D.C.:

moving homes and switching schools. (5-25-11)

A Pont Control Donort for the District of Columbia (DDF)

Support Corporation (LISC)

A Partnership of the Urban Institute and

the Washington DC Local Initiatives


### New in Neighborhood Profiles

Now updated with violent and property crime data for 2010. (9-7-11) See the latest data for:

- City
- Wards
- Advisory Neighborhood Commissions (ANCs)
- · Neighborhood clusters
- Police Service Areas (PSAs)
- · ZIP codes
- · Census tracts
- · Comparison tables

### New in Foreclosure Resources

Our foreclosure page is now updated with 2010 01 data, new quarterly charts, and provides resources about the national foreclosure crisis and its impact on the District of Columbia and the Washington region. (07-27-10)





# Social and Economic Well-Being of Youth and Children

# Youth Risk Behavior Surveillance System (YRBSS)

• Provides information on behaviors that contribute to unintentional injuries and violence; tobacco use; alcohol and other drug use; sexual behaviors that contribute to unintended pregnancy and sexually transmitted diseases.

# **Annie E Casey Foundation Kids Count**

• Provides state-specific information from local sources on well-being of children collected by KIDS COUNT grantees from state and local sources (e.g., health departments, human services agencies, and schools).

## data center KIDS COUNT

DATA BY STATE DATA ACROSS STATES DATA BOOK/REPORTS HOW-TO

## Access hundreds of measures of child well-being,

including all those regularly used in our popular Data Book and local data from our 53 grantees.

### DATA BY STATE (>)

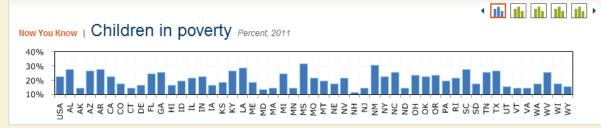
single state or territory Includes community-level data Search by location or topic Create profiles, maps, rankings, line graphs, or raw data

Data within the bounds of a

### DATA ACROSS STATES >

Data spanning the U.S. Compare states or cities Search by topic

Create maps, rankings, line graphs, or raw data



### DATA CENTER SPOTLIGHT

### NEW DEATH DATA AVAILABLE 2/20/2013

New **death** data are now available. from the National Center for Health Statistics are available for the nation and states. Sample updates:

Infant mortality Child deaths Teen deaths Child and teen death rate

### NEW DATA CENTER TOOLS

CONGRESSIONAL DISTRICT DATA -Learn how you can access Congressional District Data on

the Data Center.



### INTERACTIVE DATA WHEEL -

Explore how children are faring in vour state.




### KIDS COUNT MOBILE - Go to

mobile.kidscount.org on your

### DATA BOOK/REPORTS

UPDATED 2/27/2013















# Substance Use and Mental Health

# National Survey of Drug Use and Health (NSDUH)

• Provide sub-state estimates (Ward level) of use of alcohol, tobacco, and illegal substance and mental health disorders.

# Arrestee Drug Use and Monitoring Survey (ADAM)

• Provide information on drug-use patterns and drug market activity in 10 select cities across the US including the District of Columbia.

# **Monitoring the Future Survey**

• Provides information on youth in the 8th, 10th, and 12th grades across the nation (including the District of Columbia), asking respondents about their drug, alcohol, and tobacco use and related attitudes, beliefs, and behaviors.



updated

The 2003 NSDUH public-use data file has been updated to include 16 new variables related to respondent drug use, mental health, household composition, and geography. more...

Access the 2003 NSDUH study > Access other years of NSDUH >

Frequently Accessed Studies

updated

2013-02-01 2011 National Survey of Substance Abuse Treatment Services (N-SSATS) Released

2013-01-22 2005 National Survey on Drug Use and Health (NSDUH) data file updated

2013-01-08 2006 and 2007 National Survey on Drug Use and Health (NSDUH) data

# Criminal & Juvenile Justice

# OCTO Data Catalog (Excel and Shapefile)

• Provides relevant crime and justice data include retrospective crime and arrests, police districts, service areas, and stations.

# **MPD Statistics and Crime Website**

• Provides up-to-date information on crimes and arrests in DC with additional information on hate crimes and homicide closure rates.

# **MPD Annual Reports**

• Provides information on crime rates, homicide analyses, violent crime, property crime, bias-related crimes, firearm recoveries, arrest trends, traffic safety, calls for service, citizen complaints, and the use of force.



"One City, One Future"



## **Metropolitan Police Department**

Search Search dc.gov mpdc.dc.gov

Home Services **About MPDC** 

**Your Police District** 

Statistics and Data

In the Community

Safety & Prevention

🔯 ADD THIS 📲 😭 🐉 ... Text Resize 🔼

Statistics & Data

Get Involved!

gov

### Statistics & Data

- Crime Data at a Glance
- Citywide Crime
- Crime Totals by District
- Hate Crimes
- Homicide Closure Rates
- Juvenile Arrests
- Crime Map
- Annual Reports
- Research and Specialized Reports
- Request Crime and Activity Data

## Listen

Get up-to-date information on homicides, arrests and firearm recoveries in DC. Or use the links below to view annual official crime statistics for recent years or preliminary monthly statistics for the current year.

### Year-To-Date Crime Comparison (as of 12 am on 3/12/2013)

While the Metropolitan Police Department's Crime Mapping application is do/wn, the MPD is providing citywide crime statistics to the public. It will be updated each week day until the Crime Mapping application is back online.

### Crime in DC

. Why is the Crime Mapping Application Down?

### Metropolitan Police Department



Connect With Us 300 Indiana Avenue NW, Room 5059, Washington, DC 20001

### YTD Offense Comparison, 2012 vs. 2013 Offense YTD 2012 YTD 2013 Percent Change Homicide 14 13 -7% Assault w/ Dangerous Weapon 350 -6% 838 -10% Robbery 757 Sex Abuse 24% 37 Violent Crime Total 1.261 1,166 -8%

### MPD Wants to Know

## How are we doing?

Have a recent experience with MPD? grade. Grade us today. dc. 🚞

### Report Suspicious Activity



If you see something, say something.

911 for Police Service

# Criminal & Juvenile Justice Cont'd

# The Administrative Office of the US Court Judicial Business Reports (Federal Offenses)

 Provides information on the number of DC Federal defendants commenced, by offense and the median number of days from filing to case dispositions.

# Superior Court of the District of Columbia Statistical Summary Reports (DC Offenses)

 Provides information on criminal cases dispositions and pending caseloads between for DC and US misdemeanors, felonies, and traffic cases.

# Pretrial Services Agency for the District of Columbia (PSA) Drug Testing Statistics

• Provides monthly information on the number of adult and juvenile pretrial defendants that tested positive for illegal substance by age and drug type.

# Criminal & Juvenile Justice Cont'd

# **DC Department of Corrections**

• Provides information on the number of DC offenders incarcerated in the local Jail as well as the recidivism rates.

# Court Supervision and Offenders Services Agency (CSOSA)

• Provides demographic, supervision, charge and behavioral health service information on offenders Supervised by CSOSA.

# Criminal & Juvenile Justice Cont'd

# **Superior Court for the District of Columbia- Family Court Annual Reports**

 Provides information on juvenile referrals and include information on juveniles alleged to be delinquent, persons in need of supervision (PINS) and Interstate Compact (ISC) cases

# Department of Youth Rehabilitation Services Annual Report

• Provides information on the average daily population of committed youth by age and offense type, re-arrest and reconviction among committed youth by age and placement type, and offense severity.

# Questions?